

136 North Monroe Street Waterloo, Wisconsin 53594-1198

#### NOTICE OF A CITY OF WATERLOO PLAN COMMISSION MEETING

Pursuant to Section 19.84 Wisconsin Statutes, notice is hereby given to the public and the news media, the following meeting will be held:

## MEETING:PLAN COMMISSIONDATE:JUNE 25, 2019TIME: 7:00 p.m.LOCATION:136 N. MONROE STREET, MUNICIPAL BUILDING COUNCIL CHAMBERS

to consider the following:

- 1. CALL TO ORDER AND ROLL CALL
- 2. APPROVAL OF MEETING AND PUBLIC HEARING MINUTES: May 28, 2019
- 3. CITIZEN INPUT
- 4. COMPLIANCE & ENFORCEMENT REPORT
- 5. NEW BUSINESS
  - a. Certified Survey Map Expanding Lot 30, 520 McKay Way
  - b. Considering A Comprehensive Plan Update

#### 6. FUTURE AGENDA ITEMS & ANNOUNCEMENTS

- a. Draft Ordinance Revising The Special Assessment Policy
- b. Regulating Non-Motorized Scooters In The Downtown
- c. Zoning & Planning Map Updates
- d. Forms Updates

#### 7. ADJOURNMENT

Mo Hansa

Mo Hansen, Clerk/Treasurer Posted, Distributed & Emailed: June 19, 2019 Members: Leisses, Quimby, Crosby, Butzine, Reynolds, Lannoy and Petts

PLEASE NOTE: It is possible that members of and possibly a quorum of members of other governmental bodies of the municipality may be in attendance at the above meeting(s) to gather information. No action will be taken by any governmental body other than that specifically noticed. Also, upon reasonable notice, efforts will be made to accommodate the needs of disabled individuals through appropriate aids and services. For additional information or to request such services please contact the clerk's office at the above location.

#### WATERLOO PLAN COMMISSION – <u>MINUTES</u> May 28, 2019

#### PUBLIC HEARING - CONDITIONAL USE APPLICATION, AT&T TELECOMMUNICATIONS TOWER.

- CALL TO ORDER PUBLIC HEARING CONDITIONAL USE PERMIT SAC Wireless, on behalf of AT&T, requests a conditional use permit to allow for the construction of a 260 foot telecommunications tower at 333 Portland Road. Mayor Quimby called the public hearing to order at 7:00 p.m. in the Council Chambers. Plan Commissioners attending: Leisses, Crosby, Reynolds, Quimby, Butzine, Lannoy and Petts. Absent: none. Others attending: Eric Rhynes; Ron & Tama Griffin; Craig Strobel; Jim Jermain & Daniel Kalina, representing AT&T; Catherine Kleiber; Fire Chief Wes Benisch; Diane Graff; and the Clerk/Treasurer.
- 2. PUBLIC HEARING COMMENT Ron Griffin asked if he would get cancer; if the value of his land would decrease; and who would be responsible for ice falling on a vehicle? Jim Jermain said the tower is set back from the road to minimize ice falling; referenced a UW-Whitewater study concluding complete cell coverage is what the younger generation demands and may help property values. Jermain added cancer has been studied for years, the project would follow FCC standards for RF emission. Lindsay Reynolds said her research showed certain people have sensitivities to power lines and similar. Jermain said the tower would aid future 5g network buildout, further answering a Lannoy question, saying the tower would not become outdated. Lannoy questioned the number of pads for generators, saying the park plan showed four and this plan showed one. Jermain said per state statutes, the City could deny future co-locates. Butzine questioned the aesthetics. Catherine Kleiber referenced material she had previously sent to the Plan Commission. She spoke in opposition to the tower; said property values drop 20%; towers cause cancer clusters; real estate agents don't want to touch it. She said AT&T was pushing it 5g services on firefighters. Vern Butzine said the Fire Department had separate frequencies and would not be affected. The assess easement was described as not being for exclusive AT&T use, rather just an access easement.

Jermain described examples of how the FirstNet program had benefitted first responders. Eric Rhynes asked what type of light would be on the tower? Would it flash or not flash at night? Kalina responded saying final information from the Federal Aviation Administration was not in-hand. He said a light of some type would top the tower.

In reply to a Griffin question, service quality near the tower was confirmed. Wes Benisch said he was not against the tower location, but questioned retention of the land if someone would buy an adjacent area, getting it back on the tax roll. He suggested looking at other locations. Benisch said the tower would not interfere with WFD signals.

3. ADJOURN PUBLIC HEARING. Without objection, the Mayor closed the hearing at 7:55 pm.

#### PLAN COMMISSION REGULARLY SCHEDULED MEETING

- 1. CALL TO ORDER AND ROLL CALL. Mayor Quimby called the regularly scheduled meeting to order at 7:56 pm.
- 2. APPROVAL OF MEETING AND PUBLIC HEARING MINUTES: April 23, 2019. MOTION: Moved by Crosby, seconded by Reynolds approving the minutes. VOICE VOTE: Motion carried.
- 3. CITIZEN INPUT. None.
- 4. COMPLIANCE & ENFORCEMENT REPORT. DISCUSSION: Hansen gave a brief verbal report saying primary activity was focused on blight and other violations at 120 West Madison Street. MOTION: Moved by Reynolds, seconded by Petts to table acceptance of the report. VOICE VOTE: Motion carried.
- 5. NEW BUSINESS
  - a. Discussion/Recommendation: Application For Conditional Use Permit, SAC Wireless (on behalf of AT&T) to allow for the construction of a new 260 foot telecommunications tower at 333 Portland Road.
    MOTION: Moved by Petts, seconded by Reynolds to recommend Council approval of the application as presented. VOICE VOTE: Motion carried with Lannoy recorded as voting no. Motion carried.
- 6. FUTURE AGENDA ITEMS & ANNOUNCEMENTS. Items a-d below noted.
  - a. Draft Ordinance Revising The Special Assessment Policy
  - b. Regulating Non-Motorized Scooters In The Downtown
  - c. Zoning & Planning Map Updates
  - d. Forms Updates

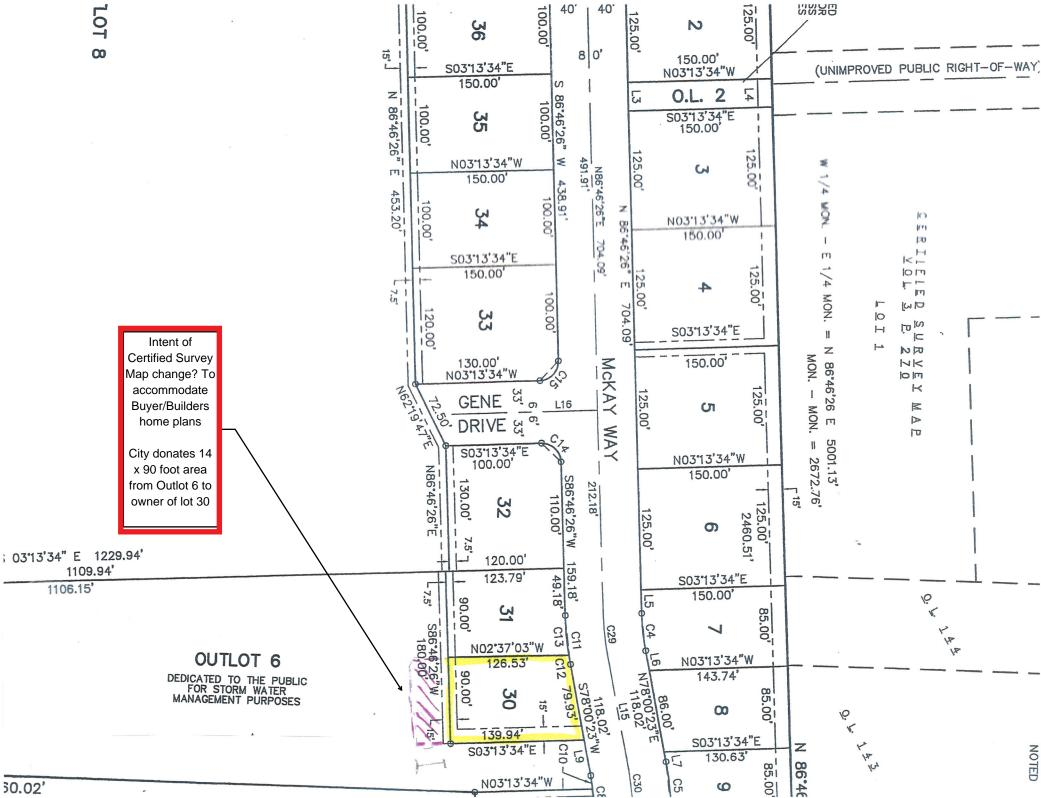
7. ADJOURNMENT. MOTION: Moved by Reynolds, seconded by Petts to adjourn. Approximate time: 8:05 p.m.


Mo Hanse

Mo Hansen Clerk/Treasurer

#### Report To The Plan Commission Open Code Enforcement Challenges 6/20/2019 11:54 AM Clerk/Treasurer

Category	Address	Responsible Party	Contact_Street	Contact_ City	Desired Outcome	Link To Ord.	Notes
Column1	Column2	Column3	Column34	Column33	Column4	Column43	Column5
OPEN Property Maintenance OPEN	McKay Way (municipal stormwater ponds south of road) 133 Harrison St	John DeWitt / Waterloo Properties Inc Brent Voelker	5375 MARINERS COVE DR UNIT 112 133 HARRISON ST	MADISON	Developer dredging of silted ponds per development agreement	§377-7 Postconstruction Stormwater Performance standards §140-7 Building	Waterloo Properties Inc. responsible for maintaining stormwater drainage ponds dedicated to City per original development agreement
Property Maintenance		brent voerker	133 HARRISON 31	WATERLOO	Complete improvement project to code	Inspector	Permit not initially pulled; contractor work not to code; SafeBuilt requires remedy; remedy incomplete due to legal dispute between contractor & owner
OPEN Neighbor complaints	100 block of Hickory Ln	David Baehr American Realtors / Old National Bank	106 West Main St.	Sun Prairie	Improved property owner care for property which was originally intended to be public space	<u>§ 377-7</u> Postconstruction Stormwater Performance standards	terminus of Hickory Ln a former park reverted to private property when the plat was voided in 2008. Former park space is design to receive and convey storm water from public street. It now discharges to private ditch which is silted in.
OPEN Neighbor complaints	136 Jefferson Street	Jon & Tara Driver	136 Jefferson St	Waterloo	Appropriate use of sump pump not creating potential pedestrian slip hazard	<u>§283-8 Clear waters</u>	discharge of sump pump to curb line doesn't flow to storm sewer creating pedestrian walk hazard near elementary school
OPEN Neighbor complaints	135 Jefferson St	Corey Besl	135 Jefferson St	Waterloo	Appropriate use of sump pump not creating potential pedestrian slip hazard	<u>§283-8 Clear waters</u>	discharge of sump pump to curb line doesn't flow to storm sewer creating pedestrian walk hazard near elementary school
OPEN Neighbor complaints	200 block of Beech Rd	David Baehr American Realtors / Old National Bank	106 West Main St.	Sun Prairie	Improved property owner care for property which was originally intended to be public space	§ 377-7 Postconstruction Stormwater Performance standards	terminus of Beech Rd (private property) collects storm water from street leading to ponding of stagnant water
OPEN Code compliance	100 McKay Way	Carl Butzine	100 McKay Way	Waterloo	Sump pump code compliance	§283-8 Clear waters	discharge of sump pump to curb line
OPEN Code compliance	120 W. Madison St	Todd Strauss	N8605 HIGHLAND RD	Watertown	100% of final inspections completed	<u>§140-7 Building</u> Inspector	Owner does not call-in for final inspection. How many incomplete final inspections do we have?
OPEN Code compliance	129 N Monroe St	Keri Sellnow	129 N Monroe St	Waterloo	Complete 1st floor build-out to code per conditional use	§140-19 Violations and penalties	Owner granted conditional use to reside on a portion of 1st floor; has not complied with building code with shared commercial & residential floor
OPEN Code compliance	213 West Madison St	Bill Hart	92 CAMBRIDGE RD	Madison	Use in compliance with zoning code	<u>§385-12 C-1 General</u> Commercial District	Use changed from printing to warehousing, no conditional use granted therefore an illegal use
OPEN Code compliance	341 Portland Rd	Ron Griffin	341 Portland Rd	Waterloo	Outdoor storage of vehicles including truck bodies or trailers limited to three	261-6 Nuisances - Storage of vehicles	recurring violation; unlicensed inoperable vehicles; no citations issued
OPEN Property Maintenance	275 S. Jackson St	Tired Iron Buyer LLC	N8117 ABENDROTH RD	WATERLOO	Property owner investment in warehouse repairs after sale of property from City to property owners <u>and no blight</u>	§219-5 Safe and sanitary maintenance of property	Door repaired wall repair in progress; 11/6 neighbor files complaint of trash, property owner contacted, property owner replies matter being addressed
OPEN Code compliance	120 W. Madison St	Todd Strauss	N8605 HIGHLAND RD	Watertown	No blighting conditions of trash and items left in rear year	§219-5 Safe and sanitary maintenance of property	2019-06-20 Building Inspector making final check on blight resolution







## Comprehensive Planning Comprehensive Planning Quick Links

Comp Planning Home Library of Plans Send DOA Notice of Comp Plan Resources DIR Home

### About

A comprehensive plan is a local government's guide to community physical, social, and economic development. Comprehensive plans are not meant to serve as land use regulations in themselves; instead, they provide a rational basis for local land use decisions with a twenty-year vision for future planning and community decisions.

The Wisconsin Comprehensive Planning Law does not mandate how a local community should grow, but it requires public participation at the local level in deciding a vision for the community's future. The uniqueness of individual comprehensive plans reflects community-specific and locally driven planning processes.

While a local government may choose to include additional elements, a comprehensive plan must include AT LEAST all of the nine elements below as defined by the Comprehensive Planning Law ( $\underline{s. 66.1001}$ ).

- Issues and Opportunities
- Housing
- Transportation
- Utilities and Community Facilities
- Agricultural, Natural and Cultural Resources
- Economic Development
- Intergovernmental Cooperation
- Land Use
- Implementation

## Wisconsin Comprehensive Planning Legislation

- <u>Comprehensive Planning Law</u> (s.66.1001)
- 2015 Wisconsin Act 391: Consistency Revisited
- <u>Comprehensive Planning Law Features and Benefits</u>

The Comprehensive Planning Law provides flexibility to local governments in addressing statutory requirements. Many communities choose to connect specific objectives, policies, and programs from throughout their comprehensive plan to responsible parties and timeframes in the implementation element, so that their hard work does not collect dust on a shelf. A central aspect of implementation is exercising land use regulation authorities.

According to <u>s. 66.1001</u>, beginning on January 1, 2010, if a town, village, city, or county enacts or amends an official mapping, subdivision, or zoning ordinance, the enactment or amendment ordinance must be consistent with that community's comprehensive plan. State statutes also call for consistency with the local comprehensive plan in several other areas, as described in the <u>Consistency Revisited article</u>.

## **Comprehensive Plan Update Requirement**

According to <u>s. 66.1001(2)(i)</u>, comprehensive plans must be updated no less than once every 10 years. However, the law does not define "update."

Optimally, the local government would update all of the background information, such as demographic data and the current land use map. It would also go through a public participatory process to evaluate all of the goals, objectives, policies, and programs put forth by the original plan and update them as needed, as well as the future land use map. Yet, a local government may also do much less to update its plan. At a minimum, the local government must go through the process outlined in <u>s. 66.1001(4)</u> to adopt the updated plan or readopt the original plan if it still meets the community's needs.

## **Comprehensive Planning and DOA**

The former Wisconsin Comprehensive Planning Grant Program financially assisted local governments in the development and adoption of comprehensive plans in the past. From 2000 through 2010, comprehensive planning grants were awarded to municipalities, counties, tribes, and regional planning commissions.

No comprehensive planning grants have been awarded since 2010. No grants are planned for the future.

The Wisconsin Land Information Program grant administrator assumes the following responsibilities related to local government comprehensive planning, but is only able to dedicate a small portion of his time toward them:


- Maintaining a record of plans adopted
- Answering common questions about comprehensive planning from land owners, local officials, and planning agencies

# CITY OF WATERLOO

SELECT INTRODUCTARY PAGES ONLY

## GREEN AND HEALTHY COMMUNITY

## COMPREHENSIVE PLAN











## The City of Waterloo: A *Green and Healthy* Community

The City of Waterloo intends to become a *Green and Healthy* Community. Being a *Green and Healthy* community means taking a system-wide perspective for resolving community issues and promoting community growth and health. The color green is symbolic of growth. The following components of a



*Green and Healthy* community are addressed and reinforced throughout this *Comprehensive Plan* Advancing each of these components will be a long-term and on-going endeavor.

## Environmental Health

Waterloo's viability relies on the health of its natural systems. The quality of the water we drink and the air we breathe as well as the integrity of the soil, natural areas, and wildlife populations provide the essential foundation for economic, social, and personal health. In Waterloo, environmental health also helps to define the community's sense of place. The City is defined, linked, and bounded by natural features like the wetlands, the Maunesha River,


natural and wildlife areas, and wooded drumlins. Paying attention to how growth and development affects these resources, and how these resources are an asset to community growth, will contribute significantly to the achievement of Waterloo's future vision.

Throughout this *Plan*, the symbol will identify policies, programs, recommendations, and strategies that specifically advance environmental health.

## Economic Health

Economic health in Waterloo is defined by the availability of opportunities for residents to efficiently meet their day-to-day employment, service, shopping, and entertainment demands within the community. Economic health in Waterloo depends on successfully fostering the growth of existing businesses in appropriate locations and encouraging the establishment of new, community-compatible businesses to broaden the tax base and provide reliable, good-paying jobs for residents. A successful approach to achieving economic health depends on building the economy around local and regional assets, strengths, and partnerships, and on promoting a compact and efficient pattern of development that allows Waterloo to effectively provide services at reasonable costs to tax payers.

Throughout this *Plan*, the symbol will identify policies, programs, recommendations, and strategies that specifically advance economic health.



## Social Health

For Waterloo to be a socially healthy community, the fundamental needs of human interaction and activity will need to be met. This includes access to a range of affordable housing types, quality



education, decent jobs, a variety of transportation options, and healthy and affordable food. A socially healthy community is one that celebrates its local community culture and fosters interaction and involvement. To facilitate interaction, Waterloo and each of its neighborhoods will be oriented around community facilities such as churches and parks, and residents should have a sense of pride and belonging as both relate to their neighborhoods and the City as a whole.

Throughout this *Plan*, the **programs**, will identify policies, programs, recommendations, and strategies that specifically advance social health.

## Personal Health

Waterloo will foster an environment that facilitates a healthy lifestyle for residents. Studies have indicated that a person's living environment can have dramatic effects on personal health. Increased physical activity, social interaction, and exposure and access to

natural resources have also been shown to improve mental health. The City plays an important role in influencing these factors. Central to this effort, the City will strive to increase opportunities for outdoor activities, community events, and meeting daily needs without using a car. Community and neighborhood design techniques such as mixing compatible land uses, decreasing distances between jobs and housing, and promoting safe and fun walking and cycling environments will be emphasized.

Throughout this *Plan*, the symbol will identify policies, programs, recommendations, and strategies that specifically advance personal health.

## **Principles of Implementation**

Keeping three principles in mind will enhance the likelihood that Waterloo will advance as a *Green and Healthy* community. These principles - Connectedness, Diversity, and Adaptability - will be apparent throughout the *Comprehensive Plan*:



**Connectedness** refers to the notion that all aspects of a community are and should be thought of as connected. A community can not advance economic and social health without thinking about environmental health, and vise versa. Identifying and building upon these connections will help advance the City's long-term goals and help Waterloo achieve success in each of the four areas of health described above.

**Diversity** refers to the idea that a healthy community relies on variety in all things. For example, providing only one or two different types and sizes of housing would mean that many people will either be unable or unwilling to live in Waterloo. The diversity concept also applies to the provision of a diversity of business types, land uses, jobs, transportation options, design features, natural resources, and recreational opportunities.

**Adaptability** relates to the idea that the City's ability to change and adapt over time will positively contribute to overall community health. This can mean being able to consider and adopt new strategies for solving community issues, revising and amending local ordinances to facilitate the achievement of certain goals, or redeveloping and revitalizing specific areas of the community to serve new or improved functions. Adaptability will help Waterloo avoid becoming stagnant and will allow for the City to overcome new challenges.

Now, we invite you to explore the City's *Comprehensive Plan* to learn for yourself how the City of Waterloo endeavors to become a *Green and Healthy* community.

## Acknowledgements

## Comprehensive Planning Committee

Todd C. Forman, Council Representative Elizabeth Perry, Plan Commission Representative Larry Cole, WEDC Representative Michael Kent Diane Hills Linda Norton Adam Jeschke

## City Staff

Morton "Mo" Hansen, City Clerk/Treasurer Lois A M Baird, Deputy City Clerk Raynelle Butzine, Secretary Eugene Weihert, Superintendent of Waterloo Utilities John Lichtenheld, City Engineer

## Planning and Design Assistance by:

VANDEWALLE & ASSOCIATES Mark Roffers, AICP, Principal Planner Megan MacGlashan, AICP, Assistant Planner Andrew Curtiss, Cartographer Ellen Hall, Communications Manager Stephanie Robey, Communications Specialist Amy Babula, Presentations Specialist Nicole Anderson, Planning Assistant Ben Webb, GIS Analyst Elona Kiefer, Assistant Designer Rebecca Maskin, GIS Intern David Tollefson, Growth Management Intern

120 East Lakeside Street Madison, WI 53715 (608) 255-3988 www.vandewalle.com Cover photos: two photos on top left courtesy of the Waterloo Area Historical Society, Ronald, L. Giese 129 N. Monroe Street, 1910 (on far left) and in 2006

## Plan Commission

Mayor Robert Thompson Christine Mosher William Dovi Elizabeth Perry Adam Jeschke Barbara Morrison John Lichtenheld (City Engineer)

## Common Council

Mayor Robert Thompson Todd Forman Christine Mosher Laura Cotting Steve Brey Jeni Quimby Chris Abell Garrett Perry

## Table of Contents

Acknowledgementsv		
Table	e of Contents	.1
Introd A. B. C. D. E.	duction Purpose of this <i>Plan</i> Planning Process General Regional Context Selection of the Planning Area Regional Planning Effort Map 1: Jurisdictional Boundaries	.5 .6 .6 .7
Chap A.	ter One: Issues and Opportunities Population Trends and Forecasts Figure 1.1: Population Trends Figure 1.2: City of Waterloo Population Projection Scenarios	<b>11</b> 11
В.	Demographic Trends      Figure 1.3: Age and Gender Distribution, 2000.      Figure 1.4: Household Characteristics Comparison      Figure 1.5: Housing Occupancy Characteristics Comparison, 2000.      Figure 1.6: Household Projections, 2005-2030	13 13 14 15
C. D. E.	Issues Raised Through Public Participation Regional Influences City of Waterloo Vision Statement Map 2: Jefferson County Regional Influences	<b>16</b> <b>23</b> <b>24</b> 25
F.	Map 3: Waterloo Area Opportunities Waterloo Vision Statement 2030 Goals, Objectives, Policies, Programs, and Recommendations	29
Chap A.	ter Two: Economic Development	<b>33</b> <b>33</b> 34 35 36 36
B.	Assessment of Desired Economic Development Focus Figure 2.6: Strengths and Weaknesses for Economic Development	
C. D.	Waterloo Downtown Market Analysis Economic Development Goals, Objectives, and Policies	

E.	Economic Development Programs and Recommendations Figure 2.7: Indoor Retail, Service, and Community Facility Development Layout (Small to Mod	
	Scale)	
	Figure 2.8: Indoor Retail, Service, and Community Facility Development Layout (Large Scale	,
	Figure 2.9: Neighborhood Business, Community Facilities, Mixed-Use	
	Figure 2.10: Redevelopment Planning and Implementation Process	
Chap	ter Three: Agricultural Resources	
А.	Character of Farming	
В.	Assessment of Farmland Viability	
C.	Farmland Preservation Efforts	
D.	Agricultural Resource Goals, Objectives, and Policies	
Е.	Agricultural Resource Programs and Recommendations	
	Map 4: Agricultural Soils	61
Chap	ter Four: Natural Resources	63
A.	Ecological Landscapes	
В.	Topography	
С.	Metallic and Non-Metallic Resources	64
D.	Groundwater	64
Е.	Watersheds and Surface Waters	64
F.	Floodplains	65
G.	Wetlands	
Н.	Woodlands and Natural Vegetation	
I.	Steep Slopes	
J.	Rare Species Occurrences/Natural Areas	
К.	Environmental Corridors	
L.	State Natural Areas/Wildlife Areas	
M.	Land Legacy Places	
N.	Glacial Heritage Area Project.	
0. D	Natural Resource Goals, Objectives, and Policies	
Р.	Natural Resource Programs and Recommendations	
	Figure 4.1: Example of Vegetative Buffer Figure 4.2: Sample Portion of a Site Assessment Checklist	
	Map 5: Natural Features	
	Map 5: Natural Features	
Chap	ter Five: Cultural Resources	66
A.	Historic Sites	
В.	Archeological Sites	
<b>C</b> .	Other Cultural Resources	
D.	Cultural Resource Goals, Objectives, and Policies	
Е.	Cultural Resource Programs and Recommendations	
	Figure 5.1: Percent of Total Population Considered Hispanic (of any race), 1990-2000	
Chan	ter Six: Land Use	66
A.	Land Use Map Categories	
л. В.	Existing Land Use Pattern	
<b>D</b> ,	Figure 6.1: Existing Land Use Totals, 2007	
	U U ,	

C.	Land Development Trends Figure 6.2: Building Permits Issued, 1995-2005	
	Figure 6.3: Total Equalized Values	
D. E	Existing Land Use Conflicts	
Е.	Land Use Projections Figure 6.4: City Population Projections Based on the 1980 to 2005 Growth Trend	
	Figure 6.5: Land Demand Projections in Five Year Increments, 2005-2030	
F.	Land Supply	
G.	Land Use Goals, Objectives, and Policies	
H.	Land Use Programs and Recommendations	
I.	Residential Land Use Categories	
J.	Non-Residential Land Use Categories	
	Mixed Use Centers	66
K.	Recommendations to Preserve Community Character	66
L.	Smart Growth Areas and Opportunities for Redevelopment	
	Figure 6.6: Perry Judd Site Redevelopment Concept Plan	66
	Map 6: Existing Land Use	66
	Map 7: Future Land Use	
	1	
Cha	pter Seven: Transportation	
А.	Existing Transportation Network	
B.	Roadways	
C.	Bridges	
D. E.	Airports Rail	
E. F.	Bicycles and Walking	
G.	Transit, Para-Transit, and Elderly/Disabled Transportation	
H.	Water and Truck Transportation	
I.	Review of State and Regional Transportation Plans	
J.	Transportation Goals, Objectives, and Policies	66
K.	Transportation Programs and Recommendations	
	Map 8: Transportation and Community Facilities	66
Cha	pter Eight: Utilities and Community Facilities	66
A.	Existing Utility and Community Facilities	66
11.	Figure 8.1: Waterloo School District Boundaries	
	Figure 8.2: Waterloo School District Enrollment, 2001-2006	
B.	Utilities and Community Facilities Goals, Objectives, and Policies	
D. С.	Utilities and Community Facilities Programs and Recommendations	
Cha	nter Nine: Housing and Neighborhood Development	66
A.	pter Nine: Housing and Neighborhood Development Existing Housing Framework	
11.	Figure 9.1: Housing Types, 1990-2000	
	Figure 9.2: Household Characteristics Comparison	
	Figure 9.3: Age of Housing as a Percent of the Total 2000 Housing Stock	

B.	Housing Programs	
C.	Housing and Neighborhood Development Goals, Objectives, and Policies	
D.	Housing and Neighborhood Development Programs and Recommendations	
	Figure 9.4: Conservation Neighborhood Design	
	Figure 9.5: Recommended Design Standards for Multi-Family Developments	66
	Figure 9.10: Sample Neighborhood Development Plan Map	
Char	oter Ten: Intergovernmental Cooperation	
A.	Regional Planning Framework	
	Figure 10.1: Development Options within	
	Jefferson County Agricultural Preservation Areas	66
B.	Intergovernmental Cooperation Goals, Objectives, and Policies	66
C.	Intergovernmental Cooperation Programs and Recommendations	
Char	oter Eleven: Implementation	
A.	Plan Adoption	
B.	Plan Monitoring and Advancement	
C.	Plan Amendments	
D.	- In Updates	
<b>E</b> .	Consistency Among Plan Elements	
F.	Implementation Programs and Recommendations	